## **LETTER • OPEN ACCESS**

# Disentangling the environmental heterogeneity, floristic distinctiveness and current threats of tropical dry forests in Colombia

To cite this article: Roy González-M et al 2018 Environ. Res. Lett. 13 045007

View the article online for updates and enhancements.

# Related content

- Ant diversity in Brazilian tropical dry forests across multiple vegetation domains Luciana Figueiredo Silva, Rayana Mello Souza, Ricardo R C Solar et al.
- Estimation of aboveground net primary productivity in secondary tropical dry forests using the Carnegie-Ames-Stanford Approach (CASA) model S Cao, GA Sanchez-Azofeifa, SM Duran
- Land use policies and deforestation in Brazilian tropical dry forests between 2000 and 2015 Mariana G V Dupin, Mário M Espírito-Santo, Marcos E Leite et al.

# **Environmental Research Letters**



#### **OPEN ACCESS**

#### RECEIVED

30 September 2017

#### REVISED

31 January 2018

# 7 February 2018

PUBLISHED

3 April 2018

Original content from this work may be used under the terms of the Creative Commons Attribution 3.0 licence.

Any further distribution of this work must maintain attribution to the author(s) and the title of the work, journal citation and DOI.



## **LETTER**

# Disentangling the environmental heterogeneity, floristic distinctiveness and current threats of tropical dry forests in Colombia

Roy González-M<sup>1,2,13</sup>, Hernando García<sup>1</sup>, Paola Isaacs<sup>1</sup>, Hermes Cuadros<sup>3</sup>, René López-Camacho<sup>4</sup>, Nelly Rodríguez<sup>5</sup>, Karen Pérez<sup>6</sup>, Francisco Mijares<sup>6</sup>, Alejandro Castaño-Naranjo<sup>7</sup>, Rubén Jurado<sup>1,8</sup>, Álvaro Idárraga-Piedrahíta<sup>9</sup>, Alicia Rojas<sup>10</sup>, Hernando Vergara<sup>11</sup> and Camila Pizano<sup>1,12,13</sup>

- <sup>1</sup> Instituto de Investigación de Recursos Biológicos Alexander von Humboldt, Av. Paseo Bolívar #16–20, Bogotá, Colombia
- <sup>2</sup> Programa de Biología, Facultad de Ciencias Naturales y Matemáticas, Universidad del Rosario, Cr. 24 #63 C–69, Bogotá, Colombia
- Programa de Biología, Universidad del Atlántico, Km. 7 Vía Puerto, Barranquilla, Colombia
- 4 Proyecto curricular de Ingeniería Forestal, Universidad Distrital Francisco José de Caldas, Cr. 5 Este #15–82 Bogotá, Colombia
- Departamento de Biología, Facultad de Ciencias, Universidad Nacional de Colombia, Cr. 30 #45-03, Bogotá, Colombia
- <sup>6</sup> Fundación Orinoquia Biodiversa, Cll. 15 #12–15 Tame, Arauca, Colombia
- Jardín Botánico de Tuluá Juan María Céspedes–INCIVA, Km. 7 Vía Mateguadua, Tuluá, Colombia
- <sup>8</sup> Asociación GAICA, Cll. 11A #32-21, Pasto, Colombia
- Instituto de Biología, Universidad de Antioquia, Cll. 67 #53–108, Medellín, Colombia
- 10 Jardín Botánico Elov Valenzuela, Av. Bucarica Floridablanca, Santander, Colombia
- Museo de Historia Natural, Universidad del Cauca, Cll. 2 #1A-25, Popayán, Colombia
- Departamento de Biología, Facultad de Ciencias Naturales, Universidad Icesi, Cll. 18 #122-135 Pance, Cali, Colombia
- <sup>13</sup> Author to whom any correspondence should be addressed.

## E-mail: cpizano@icesi.edu.co and rgonzalez@humboldt.org.co

Keywords: anthropogenic pressures, climate, forest fragments, soils, floristic composition, successional stages, tropical dry forest

Supplementary material for this article is available online

# Abstract

Tropical dry forests (TDFs) have been defined as a single biome occurring mostly in the lowlands where there is a marked period of drought during the year. In the Neotropics, dry forests occur across contrasting biogeographical regions that contain high beta diversity and endemism, but also strong anthropogenic pressures that threaten their biodiversity and ecological integrity. In Colombia, TDFs occur across six regions with contrasting soils, climate, and anthropogenic pressures, therefore being ideal for studying how these variables relate to dry forest species composition, successional stage and conservation status. Here, we explore the variation in climate and soil conditions, floristic composition, forest fragment size and shape, successional stage and anthropogenic pressures in 571 dry forest fragments across Colombia. We found that TDFs should not be classified solely on rainfall seasonality, as high variation in precipitation and temperature were correlated with soil characteristics. In fact, based on environmental factors and floristic composition, the dry forests of Colombia are clustered in three distinctive groups, with high species turnover across and within regions, as reported for other TDF regions of the Neotropics. Widely distributed TDF species were found to be generalists favored by forest disturbance and the early successional stages of dry forests. On the other hand, TDF fragments were not only small in size, but highly irregular in shape in all regions, and comprising mostly early and intermediate successional stages, with very little mature forest left at the national level. At all sites, we detected at least seven anthropogenic disturbances with agriculture, cattle ranching and human infrastructure being the most pressing disturbances throughout the country. Thus, although environmental factors and floristic composition of dry forests vary across regions at the national level, dry forests are equally threatened by deforestation, degradation and anthropogenic pressures all over the country, making TDFs a top priority for conservation in Colombia.



#### 1. Introduction

Tropical dry forests (TDFs) occur in America, Asia and Africa, where mean annual temperature is greater than 17 °C, annual rainfall ranges from 250-2000 mm and potential evapotranspiration is higher than precipitation (Holdridge 1967, Murphy and Lugo 1986, Kalacska et al 2004, Dirzo et al 2011). However, climatic limits of dry ecosystems are still unclear, as the dry biome occurs across different rainfall regimes (e.g. dry savannas can have up to 2500 mm rainfall·year<sup>-1</sup>, Lehmann et al 2011) and vary dramatically in soil conditions (Rundel and Boonpragob 1995, Sampaio 1995) and elevation. Therefore, TDFs are generally defined by their seasonality, with 3-6 dry months (precipitation < 100 mm·month<sup>-1</sup>, Portillo-Quintero and Sanchez-Azofeifa 2010), which determines the deciduous phenology of many woody plants, and the biological cycles of these forests as a whole (Pennington et al 2009, Dirzo et al 2011). In terms of floristic composition, TDFs strongly differ between South America, Africa and Asia (Dexter et al 2015), and have a high plant species turnover across the Neotropics, where species of different floristic groups are commonly restricted to a single region (DRYFLOR et al 2016).

Although TDFs are used to represent 42% of all the worlds' tropical forests (Brown and Lugo 1982), only 1000 000 km<sup>2</sup> are left worldwide (Miles et al 2006, Portillo-Quintero and Sanchez-Azofeifa 2010, Powers et al 2011), with more than 50% left in South America (Miles et al 2006). These forests have been recognized as highly endangered ecosystems (Murphy and Lugo 1986, Janzen 1988). However, research in the tropics has been concentrated on more humid forests (Powers et al 2011, Sánchez-Azofeifa and Portillo-Quintero 2011). This imbalance in knowledge has also been reflected in a general absence of studies that assess the different environmental conditions under which dry forests occur, and their degree of degradation and fragmentation across Latin America (Sánchez-Azofeifa et al 2005, Portillo-Quintero and Sánchez-Azofeifa 2010, Sánchez-Azofeifa and Portillo-Quintero 2011). For instance, recent studies showed high floristic turnover among different regions in the Neotropics (DRYFLOR et al 2016), but little is known on how differences in species composition may be related to climate and soil factors.

Accurate measurements of TDF extent and successional status are key tools for the conservation and landscape planning for these forests (Hesketh and Sánchez-Azofeifa 2014), and are necessary for addressing their ecological importance and as providers of ecosystem services (Calvo-Rodríguez et al 2016). The only analysis of TDF cover at the global scale revealed that deforestation was six times higher in Latin America (12%) compared to Asia and Africa (2%) between 1980 and 2000 (Miles et al 2006). Similarly, Olson et al (2001) and Portillo-Quintero and

Sánchez-Azofeifa (2010) showed that 66% of dry forest in Latin America has been lost due to deforestation, and only 4.5% is subject to protection. At the regional level, similar efforts to map the distribution and loss of TDFs have been published for Mexico (Trejo and Dirzo 2000, Sánchez-Azofeifa et al 2009), Puerto Rico (Martinuzzi et al 2013), Venezuela (Fajardo et al 2005) and the Antilles (Helmer et al 2008). However, few studies have evaluated the successional status and anthropogenic pressures of dry forests in the field (e.g. Larkin et al 2012), which is key information for addressing their real conservation status. Furthermore, few studies have explored how in addition to fragmentation and successional status of dry forests, environmental conditions and species composition vary across different regions, which is crucial for implementing more effective conservation and management plans for TDFs.

In Colombia, TDFs originally covered 8'882 854 ha, but around 90% of its cover was replaced by pastures, agricultural fields, and urbanization by the end of the 20th century (Etter et al 2008, García et al 2014). In fact, only 8% (720 000 ha) of TDF original cover is left in land mosaics in which successional forest covers at least 30% of the territory (384 416 ha) (García et al 2014). This means that less than 4% of the original TDFs remain as mature forests. Moreover, only 5% of what is left is preserved in protected areas (García et al 2014). Given this critical situation and the lack of information on the conservation status of this ecosystem in Colombia (Fernández-Méndez et al 2014, Pizano et al 2014), the purpose of this study was to evaluate the variation of environmental conditions, floristic composition and conservation status of TDFs at the national level by doing extensive field surveys. Specifically, we intended to answer the following three questions: (1) How do environmental conditions and floristic composition of TDFs vary across six geographic regions? (2) What are the landcover status and successional stages of TDFs across these regions? (3) Which are the main anthropogenic pressures impacting dry forests? This information will not only contribute to our understanding of the abiotic, biotic and anthropogenic factors that shape dry forests in Colombia, but can support better founded conservation and management strategies for this highly endangered ecosystem.

# 2. Methods

# 2.1. Study area

In Colombia, TDFs occur across altitudinal and climatic gradients and in transitions from humid forests to savannas (Pizano *et al* 2014). Therefore, we used the broad definition of TDFs being lowland to midelevation (up to 1200 m.a.s.l.) forests that experience at least three months of drought (<300 mm total rainfall, ~100 mm·month<sup>-1</sup>) (Mooney *et al* 1995). We used



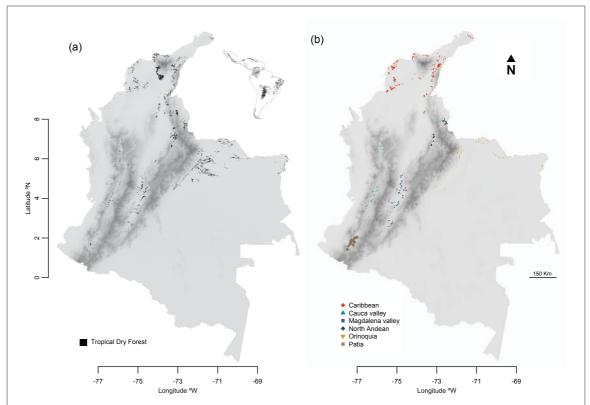


Figure 1. Current extent and distribution (a), and field sample sites across six regions of TDFs in Colombia (b), as defined by Pizano et al (2014a).

the 1:100 000 scaled national map of TDFs (Corzo and Delgado 2012) to randomly select 571 existing forest fragments (sites) within TDF landscapes in six geographic regions of Colombia suggested by Pizano et al (2014a) (figure 1, appendix table A1 available at stacks.iop.org/ERL/13/045007/mmedia). We excluded areas that appeared as dry forests in the national map, but were confirmed as not being TDFs by local experts. The number of sample sites was proportional to the extent of TDFs for each region, and it was validated by a field team of botanists, ecologists and spatial analysts.

# 2.2. Environmental variables

Climatic variables for TDF regions were estimated using the national climatic model developed by the Instituto de Hidrología, Meteorología y Estudios Ambientales and Instituto Humboldt (IAvH) of Colombia, based on 2046 weather stations around the country (monthly data in a resolution of 90 m). Selected climatic variables included mean annual temperature (MAT °C), total annual precipitation (TAP mm), total precipitation in the driest period (rainfall ≤ 300 mm in three continuous months ( $\sim 100 \,\mathrm{mm} \cdot \mathrm{month}^{-1}$ ); TPdriest mm), number of dry seasons for which precipitation is  $< 300 \,\mathrm{mm} \,(\mathrm{drySeason:} \, 1 \,\mathrm{or} \, 2 \,\mathrm{periods \cdot year}^{-1})$ and number of dry months for which precipitation is  $< 100 \,\mathrm{mm} \,\,(\mathrm{dryMonths:}\,\, 1-12 \,\mathrm{months\cdot year^{-1}})$ (appendix table A1). Soil variables included pH (in H<sub>2</sub>O), soil organic carbon content (OCarbon g·kg<sup>-1</sup>), sand content (% particles  $> 50-2000 \mu m$ ), silt content (% particles 2–50  $\mu$ m) and clay content

(% particles  $< 2 \, \mu m$ ), bulk density (BulkDens kg·m<sup>-3</sup>), cation exchange capacity (CEC cmol<sub>c</sub>·kg<sup>-1</sup>), and absolute depth to bedrock (Bedrock cm). Soil variables where obtained from the global soil information system (SoilGrids 1–km, Hengl *et al* 2014) (appendix table A1).

# 2.3. Field sampling data

Field sampling was done between August 2013 and October 2014. Field teams collected the following information at each site: geographic coordinates (Lat./Long. decimal), altitude (m), presence of vascular plant species, successional stage of forest fragments, and the anthropogenic pressures present inside the forest fragment as well as in the surrounding matrix. For plant species data collection, field teams ran a linear transect inside each forest fragment sampled, in which plant species were sampled, photographed and identified by local botanists who also collected reference specimens. All plants of height  $\geq 1.3$  m were sampled including palms, shrubs, lianas and cacti. For plants with dubious identity, 1–3 specimens were collected for taxonomic identification (appendix table A2). All specimens were processed in a local herbarium (appendix table A2) and homologated based on duplicates in the Federico Medem Herbarium in Bogotá using the APG III classification system (Haston et al 2009).

#### 2.4. Quantifying land-cover metrics

Forest fragment size and shape were quantified based on dry forest patches interpreted from a Landsat 8



Mosaic 2014 of TDF distribution published by the IAvH (15×15 m resolution) and developed following global models and protocols for image processing using remote sensing techniques (Xu and Becker 2012). Remote sensing resolution was improved using Google EarthPro® images from 2014–2015 (Yu and Gong 2012). Each fragment was mapped by visual interpretation, keeping a fixed digitalization height of 1500 m. This fixed scale assured fragment size and shape was correctly compared between and within regions. All 571 sample sites were re-interpreted using this method for land-cover metric evaluation during the field-sampling period. 77 sites were excluded from the analyses due to cloudiness in the images.

# 2.5. Successional stages and anthropogenic pressures

Botanists classified TDF successional stages in the field in four categories: no-forest (in some areas forest fragments had a different size or shape to those in the map due to difference in scale), early, intermediate, and late, based on the physiognomy and structural data including visually estimated canopy height and stem density, and the presence of pioneer and late successional species (Kalacska et al 2004, García-Millán et al 2014). Early successional forests were characterized by low stem density, open vegetation, dominance of pioneer species, and a canopy height of 10 m. Intermediate forests were defined as more dense vegetation in which intermediate-successional species were common, there was a second layer of young trees, a dense understory, and mature trees up to 15 m in height. Finally, late forests were distinguished by a multi-layer and heterogeneous canopy of more than 15 m in height with emergent trees, the presence of late-successional species, and a more open understory (Kalacska et al 2004, García-Millán et al 2014). At each sample site, anthropogenic pressures were recorded and categorized according to their impact level from the lowest to the highest as follows: ecotourism (1), hunting (2), non-timber forest product extraction (3), selective logging (4), cattle herding inside the forest (5), intensive logging (6), agriculture (7), cattle ranching (8), human infrastructure (9), hydrocarbons (10), fire (11), clearcut mining (12) and erosion (13). Cattle herding inside the forest was classified as a different pressure to cattle ranching because herding means cattle browse in the understory of TDFs (particularly during the dry season), while forests are clear-cut for the establishment of cattle ranches. Categories 1-5 and fire were recorded based on interviews with local people, while all other pressures were visually assessed.

# 2.6. Data analyses

We ran a principal component analysis (PCA) to analyze environmental heterogeneity of TDFs across Colombia, reduce climate-soil dimensionality, and identify the principal axes of variation across regions. We also used the unweighted pair-group Simpson

dissimilarity index  $(D_{Simpson})$  to evaluate plant species turnover across TDF field sites, as other authors have suggested this is an effective measure of geographical regionalization (Kreft and Jetz 2010) and floristic clustering of TDFs at different geographic scales (Dexter et al 2015, DRYFLOR et al 2016). D<sub>Simpson</sub> ranges between 0 and 1, where values close to the unit indicate maximum floristic dissimilarity. We then used the  $D_{Simpson}$  distance matrix as the basis for ordination of TDFs in regions using non-metric multidimensional scaling (NMDS, Borcard et al 2011). To test if TDF regions had significantly different mean  $D_{Simpson}$ , we used the analysis of similarity test (ANOSIM, Clarke 1993). Finally, we computed a redundancy analysis (RDA, with *Hellinger* transformation) to address how differences in species composition may be related to soil and environmental conditions, for which  $R^2$  and adjusted  $R^2$  were calculated to identify the percentage of the explained variance (Borcard et al 2011). The significance of the canonical axes in RDA was tested by a one-way analysis of variance (ANOVA) following Legendre *et al* (2011).

Total fragment size (area in hectares) was estimated based on land-cover data for each TDF region, as a key metric for estimating patch occupancy and conservation status in the landscape (McGarial and Marks 1995, Hill and Curran 2003). We also used land-cover data to calculate the shape index as the perimeter/area ratio. This index is defined as the fragment narrowing shape by which a theoretical zero value indicates an infinitely large perimeter around an infinitesimally small area (Berry 2007, Moser et al 2002). Hence, a lower value in the index indicates a more irregularly shaped form of forest fragments resulting from land-cover transformations. A one-way ANOVA and a post-hoc Tukey test were performed to compare forest fragment size (area) and shape index (perimeter/area ratio) across the six regions. Both metrics were  $\log_{10}$ -transformed to fit the assumption of normality.

Forest successional status relative frequency (%) was estimated as the sum of sites (s) in which we reported each successional category (C) divided by the total number of sites measured for each region

(R) multiplied by 100: 
$$F = 100 \times \sum_{i=1}^{s} C_i / \sum_{i=1}^{s} R_i$$
, a

descriptive summary of the successional status of TDF fragments in each region. We also estimated the relative frequency (%) of each anthropogenic pressure inside forest fragments and in the surrounding matrix across regions (anthropogenic pressures: 1–13; section 2.3). To evaluate the impact of pressures and differences across the six regions, we performed a non-parametric one-way ANOVA (Kruskal–Wallis; Sokal and Rohlf 1995, McDonald 2014), and a multiple pair comparisons test (posthoc.kruskal.nemenyi.test; Dunn 1964, Pohlert 2016), using the mean ranks of pressures per region as the level of impact. In both analyses, values higher than 6.5 indicate a high level of anthropogenic pressures for a TDF region.



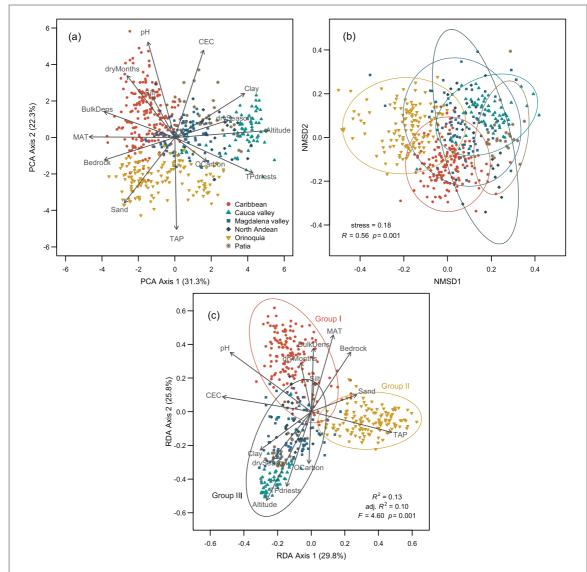


Figure 2. Variation in TDF environmental and soil conditions (a), plant species composition (b), and their correlation (c) across six TDF regions in Colombia. (a) Ordination space of environmental conditions (PCA, soil-climate variables, N=558); (b) ordination space of TDF floristic composition (NMDS, N=464) using the Simpson dissimilarity index as distance between pair-sites; and (c) RDA fitted for the floristic composition and climate-soil conditions (RDA, N=456). Ellipses represent 95% confidence intervals for all analyses.

All statistical analyses were performed using the statistical program R (R Development Core Team 2005, version 3.2.2). We used the package 'vegan' (Oksanen *et al* 2007) for estimating the Simpson dissimilarity index, the NMDS and RDA, and 'PMCMR' package for calculating the Posthoc Kruskal-Nemenyi test (Pohlert 2016). For information on how many forest sampling sites were used for each analysis, please see appendix table A3.

## 3. Results

TDFs in Colombia occur in areas with high environmental and soil variation (figure 2(a)), with a mean annual temperature of  $26.5 \pm 1.6$  °C, mean annual precipitation of  $1575.1 \pm 596.9$  mm, and one to two annual dry seasons with a total precipitation of  $115.3 \pm 65.4$  mm ( $\sim 3$  months

continuous  $< 100 \, \mathrm{mm \cdot month^{-1}})$  (appendix table A1). Soils varied from low fertility (pH < 5.5, CEC =  $11.3 \pm 4.1 \, \mathrm{cmol_c \cdot kg^{-1}})$ , high sand content (> 40%) and low organic carbon content ( $< 13 \, \mathrm{g \cdot kg^{-1}}$ ), to fertile due to high cation exchange capacity ( $> 20 \, \mathrm{cmol_c \cdot kg^{-1}}$ ), and higher content of finer textures (clay content > 30%) and organic matter ( $> 20 \, \mathrm{g \cdot kg^{-1}}$ ) (appendix table A1).

Dry forest vegetation clustered in six different groups (p = 0.001), with a clear overlap between inter-Andean valley regions (figure 2(b)). Sites across the six TDF regions showed high floristic dissimilarity (mean  $D_{\rm Sipmson} = 0.89$ , median  $D_{\rm Sipmson} = 0.92$ ), as 73.3% of plant species were found only in one region, 13.8% of species were shared between two regions, and 1.3%–4.3% species were found in 3–5 regions (appendix table A2). In fact, only three species were found in all six regions (*Guazuma ulmifolia*, *Ceiba pentandra* and *Ochroma pyramidale*, Malvaceae), and the



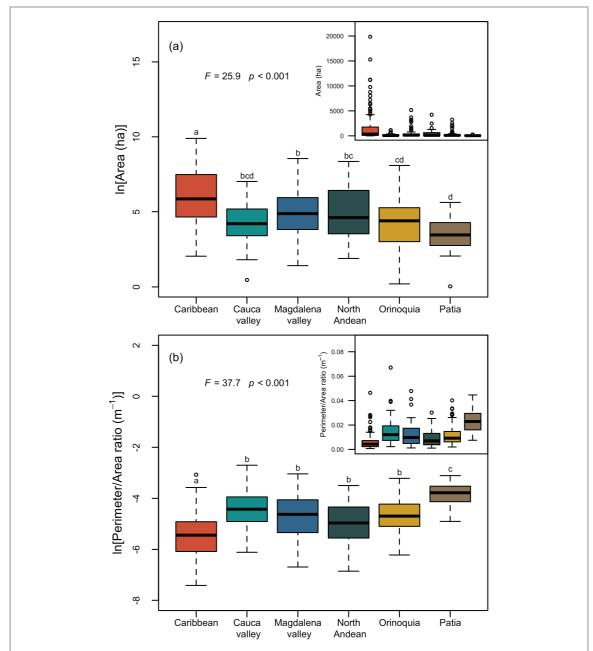


Figure 3. Fragment size in hectares (a) and shape index (perimeter/area) (b) for six regions of TDFs in Colombia. Different letters indicate statistically significant differences between groups (p < 0.05). The upper-right boxes show the forest fragment size and shape index without log transformation.

most frequently detected species varied in each region (appendix table A2). Correspondingly, we found a high floristic dissimilarity within regions, which ranged from 0.67 in Patia to 0.88 in the North Andean region in the median of  $D_{\rm Sipmson}$ .

TDFs clustered in three main floristic groups associated to climate-soil conditions (p=0.001, figure 2(c)): (1) the Caribbean, with high soil fertility (mean pH > 6.3, CEC > 20 cmol<sub>c</sub>·kg<sup>-1</sup>), the longest dry season (5.0 ± 1.7 months per dry period, TPdriest ~1–155 mm) and high aridity due to high temperatures (MAT=27.3 ± 0.9 °C) (figure 2(c), appendix table A1); (2) the Orinoquia, with total annual precipitation above 2367 mm, but dry season (3.9 ± 0.8 months) precipitation of only 40–231 mm, and soils with the highest sand content (40.4 ± 7.4%) and the lowest

fertility (pH < 5.3, CEC 11.3  $\pm$  4.1 cmol<sub>c</sub>·kg<sup>-1</sup>) (figure 2, appendix table A1), and 3) the inter-Andean valleys with high soil fertility (CEC > 19.6 cmol<sub>c</sub>·kg<sup>-1</sup>, clay content > 36.5%) and the highest total precipitation during the driest period (45–298 mm), with two annual dry seasons (figure 2, appendix table A1), and valleys with different altitudes (Cauca Valley = 375–1211 m, Magdalena Valley = 227–906 m, North Andean = 188–1154 m and Patia = 555–953 m; figures 2(a)–(c) and appendix table A1). Environmental and soil factors explained 13% ( $R^2$ ) and 10% (adjusted  $R^2$ ) of the variation in species composition (figure 2(c)), with a large proportion of unexplained variance.

A total of 332 342 ha of TDFs were mapped and validated in the field (494 forest fragments). Forest fragment size had a median of 115.2 ha and a



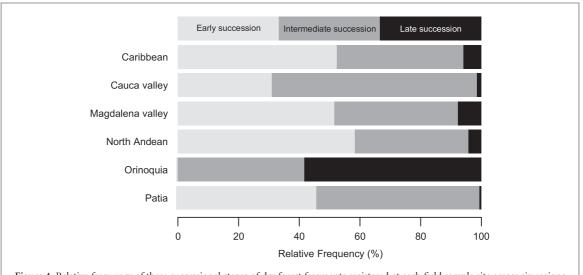


Figure 4. Relative frequency of three successional stages of dry forest fragments registered at each field sample site across six regions in Colombia.

perimeter/area ratio index of 0.008 at the national level (figure 3 (a)). The largest forest fragments where found in the Caribbean, where fragment size showed high variation (mean  $A = 1530.4 \pm 2840.4$  ha), followed by the Cauca and Magdalena Valleys, North Andean and Orinoquia (figure 3(a)). The smallest forest fragments were found in the Patia Valley, where average fragment size was  $56.9 \pm 63.9$  ha (figure 3(a)). In general, all forest fragments across the six regions had high narrowing values as a result of large perimeters around low area per patch (median shape index 0.004-0.025, figure 3(b)). In the Caribbean, although fragments were the biggest, they also had the highest narrowing, indicating high levels of transformation (median shape index 0.004, figures 3(a) and (b)). In contrast, the Patia region had the lowest fragment narrowing (median shape index 0.023, figures 3(a) and (b)) as a result of low forest patch size and regularly shaped fragment shapes. In terms of successional stages, except for the Orinoquia region, the relative frequency of late successional forests (mature forests) was lower than 7% for all regions (figure 4). An extreme case was the Patia region, where no mature forests could be found (figure 4). Correspondingly, dry forests in all regions were at either early (~31%-50%) or intermediate succession (~21%–63%), but in Orinoquia, where no early successional forests were found, and TDFs were either intermediate or mature (figure 4).

Anthropogenic pressure mean rank was higher than 6.5 inside the forest (7.2) and in the surrounding matrix (8.2) across all regions, except inside the forests in the Caribbean and Orinoquia regions (figure 5). In order of importance, the most frequent pressures for all regions inside the forests were: selective logging (reported presence 175, total represented percentage = 30.6%), herding (160, 28.0%), human infrastructure (150, 26.3%) and hunting (110, 19.3%). In contrast, the most frequently reported pressures in the surrounding matrix were: cattle-ranching (327, 57.3%), human

infrastructure (314, 54.9%), agriculture (148, 25.9%) and fire (92, 16.1%). The Magdalena Valley, North Andean and Patia regions were the most threatened by high-impact levels inside the forest (Mean rank > 8.1, figure 5(a)), while high impact levels were present in the surrounding matrix of all regions (Mean rank > 8.2, figure 5(b)), with the highest in the Patia region.

# 4. Discussion

# 4.1. Floristic distinctiveness correlates with environmental heterogeneity of TDFs in Colombia

TDFs are commonly defined as a single biome characterized by a strong seasonality in precipitation (Pennington et al 2009, Portillo-Quintero and Sanchez-Azofeifa 2010). However, these forests vary significantly in rainfall seasonality (Murphy and Lugo 1986, Gentry 1995, Murphy and Lugo 1995, Pennington et al 2009), soil nutrients, soil texture (Peña-Claros et al 2012), soil water storage (Neves et al 2015), frost (Pennington et al 2006) and altitude (Gentry 1995). Correspondingly, TDF plants have been modeled as metacommunities historically adapted to dry conditions (Pennington et al 2009) with high species turnover and endemism as a result of historical fragmentation, dispersal limitation (Linares-Palomino et al 2011, Neves et al 2015) and environmental controls (Neves et al 2015, Williams et al 2017).

We found that TDFs in Colombia cannot be defined solely on rainfall parameters such as Total annual precipitation (as defined in methods) Mean annual temperature (as defined in methods) TAP or MAT/TAP ratio (Murphy and Lugo 1986, Gentry 1995, Pennington *et al* 2009). Taken together, all environmental variables measured across six TDF regions (appendix table A1) grouped dry forests in three clusters: the Caribbean, the Orinoquia, and the inter-Andean valleys (figure 2(a)). The Caribbean



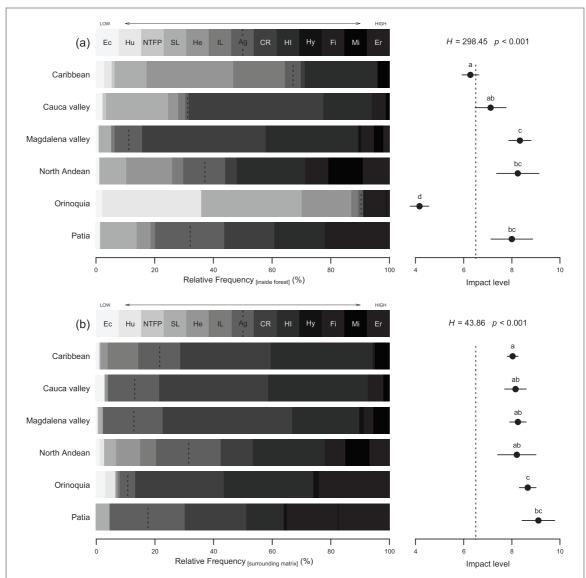


Figure 5. Frequency of anthropogenic pressures and their impact inside dry forest fragments (a) and in the surrounding matrix (b) in six regions of Colombia (N= 457). The arrows indicate the level of impact for each pressure from low (ecotourism (Ec), hunting (Hu), extraction of non-timber forest products (NTFP), selective logging (SL), herding inside the forest (He)) to high (intensive logging (IL), agriculture (Ag), cattle ranching (CR), human infrastructure (HI), hydrocarbons (Hy), fire (Fi), clear-cut mining (Mi), and erosion (Er)). Values higher than 6.5 (dashed line) in the plots indicate the presence of a high number of pressures in a given region based on the mean ranks (Kruskal–Wallis test, H). Different letters indicate statistically significant differences between groups (p < 0.05).

experiences the longest and harshest dry season with high MAT and low precipitation, similar to TDFs in Venezuela (Fajardo et al 2005) and Central America (Murphy and Lugo 1986, Gentry 1995), but contain mostly fertile soils, as a result of low nutrient leaching (Fajardo et al 2005). In contrast, the Orinoquia had a high TAP and low soil fertility as the result of high nutrient leaching (Malagón-Castro 2003) and high sand content, resulting in low soil water storage during the dry season (Medina and Silva 1990, Dezzeo et al 2008), an important determinant of dry forests across the Neotropics (Dezzeo et al 2008, Peña-Claros et al 2012, Neves et al 2015). Finally, the inter-Andean valleys had the highest soil fertility and a high variation in rainfall during the dry season (appendix table A1), with two annual dry seasons determined by Colombia's mountainous geography (Fernández-Méndez et al 2014). In addition to these marked differences in climate

and soils, these three regions differed in altitude (appendix table A1).

Matching the variation in environmental conditions, we found that 73.3% of TDF plant species were only found in one region, and that the floristic composition of dry forests in Colombia is clustered in the same three groups: the Caribbean and the inter-Andean valleys (Patia, Cauca and Magdalena Valleys and North Andean), as suggested by (DRYFLOR et al 2016), and the Orinoquia (p < 0.001), a region where TDFs have been poorly studied, but has been suggested as a separate floristic entity by Espinal and Montenegro (1977) and Pizano et al (2014a) (figures 2(b)-(c)). In fact, environmental and soil factors explained 13% of the variation in plant species composition (figure 2(c)). Similar to other dry forests in the Neotropics, we found high species turnover for both across and within regions (Linares-Palomino et al 2011,



Neves et al 2015, DRYFLOR et al 2016, Williams et al 2017), as well as high levels of endemism across TDF regions. Floristic composition in the Caribbean appears to be correlated with soils with a high pH and high bulk density, high mean annual temperature, and the longest dry season (figure 2(c)). Meanwhile, the presence of plants in the inter-Andean valleys was correlated with soils with high clay and organic carbon content, two dry seasons, and the highest altitudes (figure 2(c)). For example, *Trichilia carinata* and Trichilia oligofoliolata are restricted to the Magdalena Valley, although locally abundant (González-M et al 2016) (appendix table A2). Finally, dry forests of the Orinoquia, with the most unique flora, are characterized by sandy soils and the highest precipitation (figure 2(c)). This supports the hypothesis that TDFs in northern South America were isolated from other dry areas due to geography barriers such as rainy formations (Amazonia and Chocó), and the Andes (Gentry 1982, Pennington et al 2009). A caveat of our study is that we only sampled plant species of  $\geq 1.3 \,\mathrm{m}$  in height, therefore excluding species important for dry forests such as epiphytes and herbs (Linares-Palomino et al 2009, Pizano et al 2014a). On the other hand, although the correlation between environmental and soil conditions and floristic distinctiveness was clear, we failed to explained a large fraction (87%) of the variation in dry forest species composition (figure 2(c)). However, as reported before, given the many factors that determine plant species composition, this is a usual result of studies on floristic composition over similar spatial scales with species presenceabsence data (Guisan et al 1999, Neves et al 2015).

We also found that the most widespread dry forest species were generalists that are favored by forest disturbance and early successional stages (appendix table A2), as reported by previous studies (Uribe et al 2001, López-Camacho et al 2012, Castellanos-Castro and Newton 2015, Williams et al 2017) for other TDFs (Newbold et al 2014), indicating the incipient successional status of dry forests at the regional level (Derroire et al 2016). Furthermore, we found an introduced invasive species (V. farnesiana) among the most common species of TDFs throughout the country, suggesting that TDFs are also highly susceptible to invasion (Pizano et al 2014a). This shows the importance of taking into account human land-cover disturbances as determinants of floristic composition and species turnover of TDFs (Larkin et al 2012).

# 4.2. Successional status and current threats of TDFs in Colombia

Previous studies using remotely sensed data have shown that TDFs are highly fragmented in the Neotropics (Fajardo *et al* 2005, Miles *et al* 2006, Rodríguez *et al* 2008, Portillo-Quintero and Sanchez-Azofeifa 2010). However, field-collected information on forest fragment shape and size, successional stage, species

composition and forest conservation status, is rare. Anthropogenic pressures in TDFs vary from hunting, selective logging and local clearing with fire (for agriculture and cattle ranching) to complete deforestation and soil desertification (Janzen 1988, 1988a, García *et al* 2014), but are still fairly unexplored in the Neotropics. In particular, methods such as satellite image analysis are unable to detect subtle changes in the forest due to hunting, non-timber forest harvesting, selective logging, invasion of exotic species and understory thinning due to cattle herding (Peres *et al* 2006).

In an extensive and unique field survey at the national level, we found that TDFs in Colombia are highly fragmented, narrowly shaped, and comprise mostly early and intermediate successional stages, with very little mature forest (figures 3 and 4). At the national level, dry forest comprises very small and highly irregularly shaped forest fragments, with larger remnants only found in the Caribbean and the Magdalena Valley (figure 3). Furthermore, of the 332 342 ha of TDFs mapped across six regions, between 31%–50% of the fragments contained early, ~21%–63% intermediate, and less than 7% mature forest (except for Orinoquia) (figure 4).

On the other hand, high-impact disturbances such as human infrastructure and hunting were common inside dry forest fragments in all regions but Orinoquia, where lower-impact disturbances (cattle herding, hunting, non-timber forest product extraction, and ecotourism) were more important (figure 5(a)). Similarly, pressures in the surrounding matrix included higher-impact disturbances such as cattle ranching, human infrastructure, agriculture and fire in all regions (figure 5(b)). Orinoquia, an extensive area (285 440 km<sup>2</sup>), had the least pressures inside the forest (figure 5(a)), and was the only region where mature TDFs still exist (figure 4). However, this is the new agricultural frontier as declared by the Colombian government, and therefore presented high-impact anthropogenic pressures in the surrounding matrix. Thus, in contrast to a tendency towards conservation, deforestation and degradation of TDFs, at the national level will probably tend to increase as a result of high-impact pressures detected in all regions. In particular, previous studies have shown that both highand low-impact pressures may further degrade TDFs. For example, in the dry forests of Sonebhadra (India), an increase in human population led to increased illegal tree felling, extraction of non-timber resources and cattle herding, which led to significant declines in 52% of the population of all 65 forest plant species (Sagar and Singh 2004). Furthermore, degradation of TDFs may substantially increase carbon emissions, negatively impacting payment schemes such as the 'Reduced Emissions from Forest Deforestation and Degradation' (REDD), one of the most advocated conservation strategies for TDFs (Portillo-Quintero et al 2015). However, more extensive field work and satellite



and remote sensing methods (Peres *et al* 2006, García-Millán *et al* 2014, Li *et al* 2017), as well as studies on the response of species to disturbance (Newbold *et al* 2014), need to be done to better estimate the extent and impact of anthropogenic pressures on TDFs.

# 5. Conclusions

Although considered a biome, TDFs have been shown to differ both environmentally and floristically at the regional scale (Murphy and Lugo 1986, Gentry 1995, Murphy and Lugo 1995, Pennington et al 2006, Pennington et al 2009, Peña-Claros et al 2012, Neves et al 2015). In this extensive field survey in Colombia, we found that both environmental and floristic characteristics of TDFs varied significantly across regions, and grouped dry forests in three separate entities: the Caribbean, the inter-Andean valleys, and the Orinoquia region. In fact, we found a high species turnover across and within regions (Linares-Palomino et al 2011, Neves et al 2015, DRYFLOR et al 2016), and high levels of regional endemism. At the same time, the most common dry forest tree species were generalists that are favored by forest disturbance and are common in early successional stages. Thus, disturbance is a key determinant of plant community composition in the dry forests of Colombia.

In addition to differences in environmental conditions and plant species across dry forest regions, our broad field study allowed us to verify that TDFs are highly fragmented, consisting of irregularly shaped forest fragments, and of mostly early and intermediate successional forests across the national level (Portillo-Quintero and Sanchez-Azofeifa 2010). Furthermore, anthropogenic pressures inside forest fragments and in the surrounding matrix were equally high across all regions of dry forest, with high-impact disturbance such as human infrastructure, fire, cattle ranching and agricultural plantations dominating TDFs across the country. Thus, the protection of TDF should be a priority in Colombia, where environmental, biotic, successional, and human dimensions need to be considered for assuring more effective management and conservation strategies of these unique forests.

# Acknowledgments

We thank the owners and administrators of all TDF areas that we visited for their hospitality and assistance. The Federico Medem Herbarium allowed the use of their facilities for processing and identifying plant vouchers, also local herbaria: DUGAND (Universidad del Atlantico), TULV-INCIVA, HUA (Universidad del Antionquia), UDBC (Universidad Distrital Francisco José de Caldas), CDMB (Jardín Botánico de Bucaramanga), CAUP (Universidad del Cauca). Financial support was provided by Ministerio de Ambiente y Desarrollo Sostenible of Colombia

and the Interamerican Development Bank Technical Cooperation # ATN/BD-15408-CO. We gratefully acknowledge the Colombian TDF Network students and research assistants for their invaluable field assistance. Statistical recommendations by Dr Marius Bottin and comments by three anonymous reviewers greatly improved this paper.

#### ORCID iDs

Roy González-M https://orcid.org/0000-0002-4346-998X

Camila Pizano https://orcid.org/0000-0003-4124-1348

## References

Berry J K 2007 Map Analysis: Understanding Spatial Patterns and Relationships (San Francisco, CA: GeoTec Media) p 224 Borcard D, Gillet F and Legendre P 2011 Numerical Ecology with R (New York: Springer) p 306

Brown S and Lugo A E 1982 The storage and production of organic matter in tropical forests and their role in the global carbon cycle *Biotropica* 14 161–87

Calvo-Rodríguez S, Sanchez-Azofeifa A G, Durán S and Espírito-Santo M 2016 Assessing ecosystem services in neotropical dry forests: a systematic review *Environ. Conserv.* 44 34–43

Castellanos-Castro C and Newton A 2015 Environmental heterogeneity influences successional trajectories in Colombian seasonally dry tropical forests *Biotropica* 47 660–71

Clarke K R 1993 Non-parametric multivariate analyses of changes in community structure *Austr. J. Ecol.* 18 117–43

Corzo G and Delgado J 2012 Escenarios geográficos para la restauración del bosque seco en Colombia, Reporte Técnico (Bogotá: Universidad ICESI, Instituto de Investigación de Recursos Biológicos Alexander von Humboldt, Ministerio de Ambiente y Desarrollo Sostenible) p 46

Derroire G *et al* 2016 Resilience of tropical dry forests–a meta-analysis of changes in species diversity and composition during secondary succession *Oikos* 125 1386–97

Dezzeo N, Flores S, Zambrano-Martínez S, Rodgers L and Ochoa E 2008 Estructura y composición florística de bosques secos y sabanas en los Llanos Orientales del Orinoco, Venezuela *Interciencia* 33 773–40

Dexter K G *et al* 2015 Floristics and biogeography of vegetation in seasonally dry tropical regions International *Forestry Rev.* 17 10–32

Dirzo R, Young H S, Mooney H A and Ceballos G 2011

Introduction Seasonally Dry Tropical Forests: Ecology and
Conservation ed R Dirzo, H S Young, H A Mooney and G
Ceballos (Washington, DC: Island Press) pp 11–3

DRYFLOR B R K *et al* 2016 Plant diversity patterns in neotropical dry forests and their conservation implications *Science* **353** 1383–7

Dunn O J 1964 Multiple contrasts using rank sums *Technometrics* 6 241–52

Espinal L S and Montenegro E 1977 Formaciones Vegetales de Colombia (Bogotá: Instituto Geográfico Agustín Codazzi)

Etter A, McAlpine C and Possingham H 2008 Historical patterns and drivers of landscape change in Colombia since 1500: a regionalized spatial approach Ann. Assoc. Am. Geogr. 98 2–23

Fajardo L, González V, Nassar J M, Lacabana P, Portillo C A, Carrasquel F and Rodríguez J P 2005 Tropical dry forests of Venezuela: characterization and current conservation status *Biotropica* 37 531–46



- Fernández-Méndez F, Melo O, Alvarez E, Perez U and Lozano A 2014 Status of knowledge, conservation and management of tropical dry forest in the Magdalena river valley, Colombia *Tropical dry forests in the Americas: Ecology, Conservation and Management* ed A Sánchez-Azofeifa, J S Powers, G W Fernandes and M Quesada (Boca Raton, FL: CRC Press) pp 35–54
- García H, Corzo G, Isaacs P and Etter A 2014 Distribución y estado actual de los remanentes del bioma de bosque seco tropical en Colombia: insumos para su gestión Bosque seco tropical en Colombia ed C Pizano and H García (Bogotá: Instituto de Investigación de Recursos Biológicos Alexander von Humboldt) pp 229–51
- García-Millán V E, Sánchez-Azofeifa A, Málvarez-García G C and Rivard B 2014 Quantifying tropical dry forest succession in the Americas using CHRIS/PROBA Remote Sens. Environ. 144 120–36
- Gentry A H 1982 Neotropical floristic diversity: phytogeographical connections between Central and South America, pleistocene climatic fluctuations, or an accident of the Andean orogeny? Ann. Mo. Bot. Gard. 69 557–93
- Gentry A H 1995 Diversity and floristic composition of neotropical dry forests *Seasonally Dry Tropical Forests* ed S H Bullock, H A Mooney and E Medina (Cambridge: Cambridge University Press) pp 146–94
- González-M R et al 2016 Monitoreo de la vegetación en los bosques secos de Colombia *Biodiversidad 2016 Estado y tendencias de la biodiversidad continental de Colombia* ed L A Moreno, G Andrade and L F Ruíz (Bogotá: Instituto de Investigación de Recursos Biológicos Alexander von Humboldt) p 306
- Guisan A, Weiss S B and Weiss A D 1999 GLM versus CCA spatial modeling of plant species distribution *Plant Ecol.* **143** 107–22
- Haston E, Richardson J E, Stevens P E, Chase M W and Harris D J 2009 The linear angiosperm phylogeny group (LAPG) III: a linear sequence of the families in APG (III) Bot. J. Linean. Soc. 161 128–31
- Helmer E H, Kennaway T A, Pedreros D H, Clark M L, Marcano-Vega H, Tieszen L L, Ruzycki T R, Schill S R and Carrington C M S 2008 Land cover and forest formation distributions for St. Kitts, St. Eustatius, Grenada and Barbados from decision tree classification of cloud-cleared satellite imagery *Carib. J. Sci.* 44 175–98
- Hengl T  $\it et al$  2014 SoilGrids1km–global soil information based on automated mapping PLoS ONE 9 e105992
- Hesketh M and Sánchez-Azofeifa A 2014 A review of remote sensing of tropical dry forests *Tropical Dry Forests in the Americas: Ecology, Conservation and Management* ed A Sánchez-Azofeifa, J S Powers, G W Fernandes and M Quesada (Boca Raton, FL: CRC Press) pp 83–100
- Hill J L and Curran P J 2003 Area, shape and isolation of tropical forest fragments: effects on tree species diversity and implications for conservation J. Biogeogr. 30 1391–403
- Holdridge L R 1967 *Life Zone Ecology* (San Jose: Tropical Science Center)
- Janzen D H 1988 Tropical dry forests: the most endangered major tropical ecosystems *Biodiversity* ed E O Wilson (Washington, DC: National Academy Press) pp 130–6
- Janzen D H 1988a Management of habitat fragments in a tropical dry forest: growth Ann. Mo. Bot. Gard. 75 105–16
- Kalacska M, Sanchez-Azofeifa G A, Calvo-Alvarado J C, Quesada M, Rivard B and Janzen D H 2004 Species composition, similarity and diversity in three successional stages of a seasonally dry tropical forest Forest Ecol. Manage. 200 227–47
- Kreft H and Jetz W 2010 A framework for delineating biogeographical regions based on species distributions J. Biogeogr. 37 2029–53
- Larkin C C, Kwit C, Wunderle J M Jr, Helmer E H, Stevens M H H, Roberts M T K and Ewert D N 2012 Disturbance type and plant successional communities in Bahamian dry forests *Biotropica* 44 10–8

- Legendre P, Oksanen J and Braak C J F 2011 Testing the significance of canonical axes in redundancy analysis *Methods Ecol. Evol.* 2 269–77
- Lehmann C E R, Archibald S A, Hoffmann W A and Bond W J 2011 Deciphering the distribution of the savanna biome *New Phytol.* **191** 197–209
- Li W, Cao S, Campos-Vargas C and Sanchez-Azofeifa A 2017 Identifying tropical dry forest extent and succession via the use of machine learning techniques *Int. J. Appl. Earth Obs. Geoinf.* 63 196–205
- Linares-Palomino R, Cardona V, Hennig E I, Hensen I, Hoffmann D, Lendzion J, Soto D, Herzog S K and Kessler M 2009

  Non-woody life-form contribution to vascular plant species richness in a tropical American forest *Plant Ecol.* 201

  87–99
- Linares-Palomino R, Oliveira-Filho A T and Pennington R T 2011 Neotropical seasonally dry forests: diversity, endemism and biogeography of wood plants *Seasonally Dry Tropical Forests: Ecology and Conservation* ed R Dirzo, H S Young, H A Mooney and G Ceballos (Washington, DC: Island Press) pp 3–21
- López-Camacho R, González-M R and Cano M 2012 *Acacia* farnesiana (L.) Willd. (Fabaceae: Leguminosae), una especie exótica con potencial invasivo en los bosques secos de la isla de Providencia (Colombia) *Biota* 13 232–46
- Malagón-Castro D 2003 Ensayo sobre tipología de suelos colombianos—Énfasis en génesis y aspectos ambientales *Rev. Acad. Colomb. Cienc.* 27 319–41
- Martinuzzi S, Gould W A, Vierling L A, Hudak A T, Nelson R F and Evans J S 2013 Quantifying tropical dry forest type and succession: substantial improvement with LiDAR *Biotropica* 45 135–46
- McDonald J H 2014 *Handbook of Biological Statistics* 3rd edn (Baltimore, MD: Sparky House) p 299
- McGarial K and Marks B J 1995 FRAGSTAT: Spatial Pattern Analysis Program for Quantifying Landscape Structure (Portland, OR: Department of Agriculture, Forest Service, Pacific Northwest Research Station) p 120
- Medina E and Silva F J 1990 Savannas of Northern South America: A steady state regulated by water-fire interactions on a background of low nutrient availability *J. Biogeogr.* 17 403–13
- Miles L, Newton A C, DeFries R S, Ravilious C, May I, Blyth S, Kapos V and Gordon J E 2006 A global overview of the conservation status of tropical dry forests *J. Biogeogr.* 33 491–505
- Mooney H A, Bullock S H and Medina E 1995 *Introduction*Seasonally Dry Tropical Forests ed S H Bullock, H A Mooney
  and E Medina (Cambridge: Cambridge University Press)
  pp 1–8
- Moser D, Zechmeister H G, Plutzar C, Sauberer N, Wrbka T and Grabherr G 2002 Landscape patch shape complexity as an effective measure for plant species richness in rural landscapes *Landsc. Ecol.* 17 657–69
- Murphy P and Lugo A 1986 Ecology of tropical dry forest *Annu.* Rev. 17 67–88
- Murphy P and Lugo A 1995 Dry forests of Central America and the Caribbean *Seasonally Dry Tropical Forests* ed S H Bullock, H A Mooney and E Medina (Cambridge: Cambridge University Press) pp 9–34
- Neves D M, Dexter K G, Pennington R T, Bueno M L and Oliveira-Filho A T 2015 Environmental and historical controls of floristic composition across the South American Dry Diagonal *J. Biogeogr.* 42 1566–76
- Newbold T *et al* 2014 A global model of the response of tropical and sub-tropical forest biodiversity to anthropogenic pressures *Proc. R. Soc. B* 281 20141371
- Oksanen J, Kindt R, Legendre P, O'Hara B and Stevens M H H 2007 *The Vegan Package Version 1.8-8* (Oulu: R Foundation for Statistical Computing)
- Olson D M  $\it~et~al~2001$  Terrestrial ecoregions of the world: a new map of life on earth  $\it BioScience~51~933-8$



- Pennington R T, Lewis G P and Ratter J A 2006 An overview of the plants diversity, biogeography and conservation of Neotropical savannas and seasonally dry forests *Neotropical Savannas and Seasonally Dry Forests* ed R T Pennington, G P Lewis and J A Ratter (Miami: CRC) pp 1–30
- Pennington R T, Lavin M and Oliveira-Filho A 2009 Woody plant diversity, evolution, and ecology in the tropics: perspectives from seasonally dry tropical forests Annu. Rev. Ecol. Evol. Syst. 40 437–57
- Peña-Claros M *et al* 2012 Soil effects on forest structure and diversity in a moist and a dry tropical forest *Biotropica* 44
- Peres C A, Barlow J and Laurance W F 2006 Detecting anthropogenic disturbance in tropical forests *Trends Ecol. Evol.* 21 227–9
- Pizano C, Cabrera M and García H 2014 Bosque seco tropical en Colombia: Generalidades y contexto *Bosque seco tropical en Colombia* ed C Pizano and H García (Bogotá: Instituto de Investigación de Recursos Biológicos Alexander von Humboldt) pp 37–47
- Pizano C *et al* 2014a Las plantas de los bosques secos de Colombia *Bosque seco tropical en Colombia* ed C Pizano and H García (Bogotá: Instituto de Investigación de Recursos Biológicos Alexander von Humboldt) pp 49–93
- Pohlert T 2016 Calculate Pairwise Multiple Comparisons of Mean Rank Sums Version 4.1 (Oulu: R Foundation for Statistical Computing) p 31
- Portillo-Quintero C A and Sanchez-Azofeifa G A 2010 Extent and conservation of tropical dry forests in the Americas *Biol. Conserv.* **143** 144–55
- Portillo-Quintero C A, Sanchez-Azofeifa A, Calvo-Alvarado J, Quesada M and Espirito-Santo M M 2015 The role of tropical dry forests for biodiversity, carbon and water conservation in the neotropics: lessons learned and opportunities for its sustainable management *Reg. Environ. Change* 15 1039–49
- Powers J S, Corre M D, Twine T E and Veldkamp E 2011 Geographic bias of field observations of soil carbon stocks with tropical land-use changes precludes spatial extrapolation *Proc. Natl Acad. Sci.* 108 6318–22
- R Development Core Team 2005 R: A Language and Environment for Statistical Computing (Vienna: R Foundation for Statistical Computing)
- Rodríguez J P, Nassar J M, Rodríguez-Clark K M, Zager I, Portillo-Quintero C A, Carrasquel F and Zambrano S 2008

- Tropical dry forests in Venezuela: assessing status, threats and future prospects *Environ. Conserv.* **35** 311–8
- Rundel P W and Boonpragob K 1995 Dry forest ecosystems of Thailand *Seasonally Dry Tropical Forests* ed S H Bullock, H A Mooney and E Medina (Cambridge: Cambridge University Press) pp 35–63
- Sagar R and Singh J S 2004 Local plant species depletion in a tropical dry deciduous forest in northern India Environ. Conserv. 31 55–62
- Sampaio E V S B 1995 Overview of the Brazilian caatinga Seasonally Dry Tropical Forests (Cambridge: Cambridge University Press) pp 35–63
- Sánchez-Azofeifa G, Kalacska M, Quesada M, Calvo-Alvarado J C, Nassar J M and Rodríguez J P 2005 Need for integrated research for a sustainable future in tropical dry forests *Conserv.*
- Sánchez-Azofeifa G, Quesada M, Cuevas-Reyes P, Castillo A and Sánchez-Montoya G 2009 Land cover and conservation in the area of influence of the Chamela-Cuixmala Biosphere Reserve, Mexico Forest Ecol. Manage. 258 907–12
- Sánchez-Azofeifa G and Portillo-Quintero C 2011 Extent and drivers of change of neotropical seasonally dry tropical forests Seasonally Dry Tropical Forests: Ecology and Conservation ed R Dirzo, H S Young, H A Mooney and G Ceballos (Washington, DC: Island Press) pp 45–57
- Sokal R and Rohlf J 1995 *Biometry: The Principles and Practice of Statistics in Biological Research* (San Francisco, CA: Freeman) p 887
- Trejo I and Dirzo R 2000 Deforestation of seasonally dry tropical forest: a national and local analysis in Mexico *Biol. Conserv.* 94 133–42
- Uribe A, Veláquez P and Montoya M 2001 Ecología de poblaciones de *Attalea butyracea* (Arecaceae) en un área de bosque seco tropical (Las Brisas, Sucre, Colombia) *Actual Biol.* **23** 33–9
- Williams J N, Trejo I and Schwartz M W 2017 Commonness, rarity and oligarchies of woody plants in the tropical dry forests of Mexico *Biotropica* 49 493–501
- Xu H and Becker P 2012 ArcGIS data models for managing and processing imagery Int. Arch. Photogramm. Remote Sens. Spat. Inf. Sci. 39 97–101
- Yu L and Gong P 2012 Google Earth as a virtual globe tool for earth science applications at the global scale: progress and perspectives *Int. J. Remote Sens.* 33 3966–86